
# **Project Status**

Construction Progress
Photographs – December 2008



### Dockside Streets "A" and "F"





Road Allowance Clearing

### Dockside Streets "A" and "F"





# East Bayfront Temporary District Energy Plant





### East Bayfront Temporary District Energy Plant






Site RA/RM Excavation

### First Waterfront Place/Corus Entertainment





### East Bayfront Hydro Service





# East Bayfront Hydro Chamber





#### West Don Lands Flood Protection Landform





#### West Don Lands Flood Protection Landform





#### Martin Goodman Trail at Ontario Place






#### Martin Goodman Trail at Ontario Place






MGT South Side of Lakeshore

# Rees Slip Wave Deck





# Rees Slip Wave Deck





### Simcoe Slip Wave Deck





# Simcoe Slip Wave Deck



